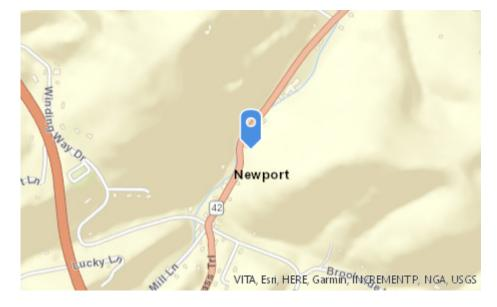
Mountain Valley Watch

Erosion Control Survey

Survey Date	08/02/2018 7:30 PM
Construction Stage	active construction

Location

Lat: 37.29679 Lon: -80.49351



Construction Site Conditions

evidence of sediment leaving the construction site, evidence of erosion at the site Sediment plume, Stream water discolored, Increased sediment deposition

Aerial









Additional Pictures






Additional Notes

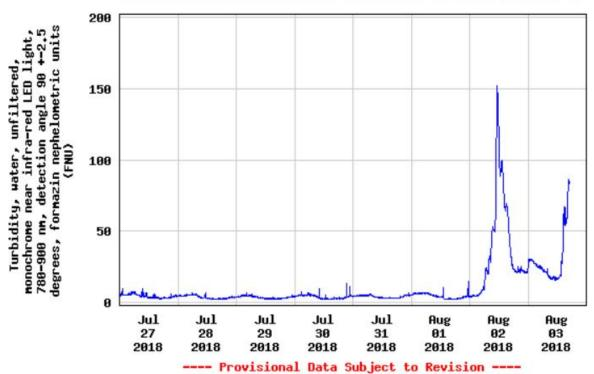
General conditions of Sinking Creek on August 3, 2018 downstream from several areas of runoff into tributaries which run into Sinking Creek and less than a mile upstream from USGS data collection point on Sinking Creek.

Add Photo









USGS 0317154954 SINKING CREEK ALONG ROUTE 604 NEAR NEWPORT, VA